## **Compiled Geological Field Report of the year 2016-17**




## A GEOLOGICAL FIELD TOUR TO SARAFGARH DAM SITE (21\_12\_2016)

(Banded Rock Exposed near Sarafgarh dam )



(A view of Sarafgarh Dam)





(Photograph at Sarafgarh Dam Site)

## GEOLOGICAL FIELD TOUR TO LANGIBERNA LIMESTONE MINES (2\_12\_2016)



(A Side view of Limestone Mine)



(Limestone crushing Machine)




(Geologist explaining the work at Mines)



(At Langiberna Mines Site)

## GEOLOGICAL FIELD TOUR TO KANIKA AREA, SUNDARGARH (03\_2\_2017)




(Rock exposure near Kanika area)



(Cross bedding structure in the sedimentary rock)



(paleo art in the sedimentary rock suggesting archeological work in the sedimentary rock)



(GROUP PHOTO NEAR THE EXPOSURE)